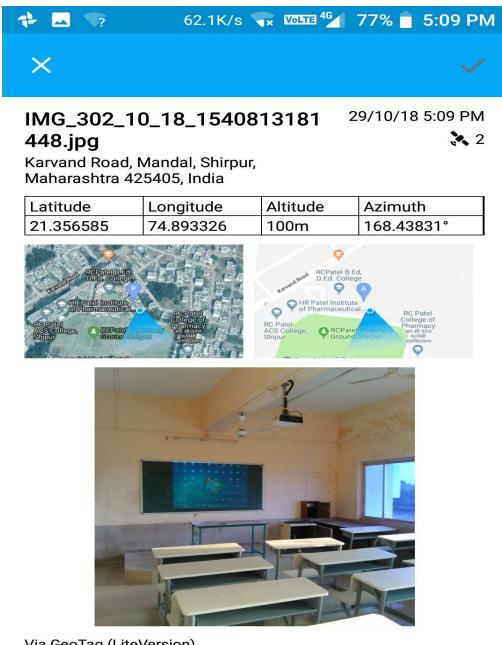

4.1.3 Percentage of classrooms and seminar halls with ICT - enabled facilities such as smart class, LMS, etc.

### Geo-tagged Photos of Classroom and Seminar hall

**Class Room No. 1** 







2

#### 29/10/18 5:10 PM IMG\_302\_10\_18\_1540813208 186.jpg

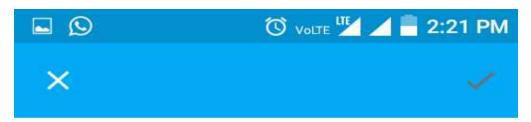
Karvand Road, Mandal, Shirpur, Maharashtra 425405, India

L	_atitude	Longitude	Altitude	Azimuth
2	21.356556	74.893281	100m	174.67801°









# IMG\_302\_10\_18\_154080305/69/18 2:20 PM 400.jpg 2

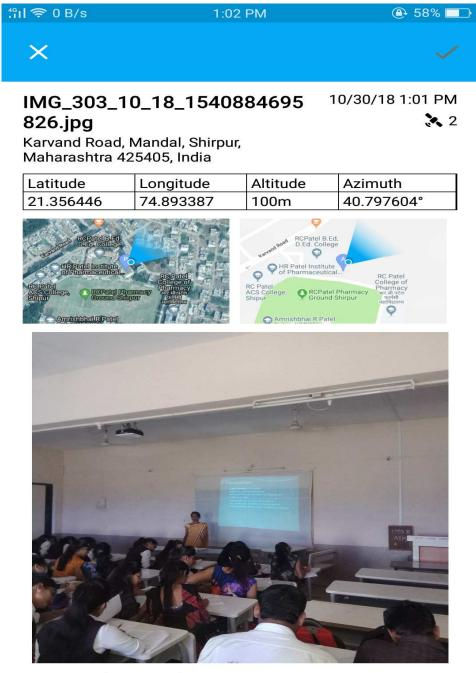
Karvand Road, Mandal, Shirpur, Maharashtra 425405, India

Latitude	Longitude	Altitude	Azimuth
21.35668	74.893364	100m	0.0°





### Seminar Hall 1





## Seminar Hall 2



# IMG\_303\_10\_18\_1540901260 30/10/18 5:37 PM 115.jpg 2

Latitude	Longitude	Altitude	Azimuth
21.356503	74.893326	100m	-125.500885°









